COMMONWEALTH OF VIRGINIA DEPARTMENT OF ENVIRONMENTAL QUALITY WATER PLANNING DIVISION JUTTA SCHNEIDER, DIRECTOR

P.O.BOX 1105 Richmond, Virginia 23218

Subject: Guidance Memo No. 09-2005

Monitoring of Lakes and Reservoirs

To: Regional Directors

From: Jutta Schneider, Water Planning Division Director

Date: October 26, 2020

Copies: Regional Water Quality Planning Managers and staff, Water Planning Division

Managers, WMA Staff

Summary:

This guidance supersedes all agency Monitoring of Lakes and Reservoirs guidance prior to <u>2020</u> and provides direction to agency staff on how to implement lake/reservoir water quality monitoring. <u>Significant updates to this guidance since 2002 include implementing the new surface water quality standard regulation (9 VAC 25-260-187), effective as of August 14, 2007, which added nutrient criteria for significant manmade lakes and reservoirs and the two natural lakes in Virginia. Triennial Review updates to 9 VAC 25-260-187 included the definition of lacustrine zone, which allows for dissolved oxygen sampling throughout the lake to determine thermal stratification and adds several additional lakes (8) to the significant lakes list. Updates to 9VAC25-260-50 include applying dissolved oxygen and pH criteria apply only to the epilimnion of thermally-stratified lakes listed in 9 VAC 25-260-187. In 2020, all references to lake/reservoir assessment methodology were moved to DEQ's Water Quality Assessment Guidance Manual.</u>

Electronic Copy:

Once effective, an electronic copy of this guidance will be available on:

- The Virginia Regulatory Town Hall under the Department of Environmental Quality (http://www.townhall.virginia.gov/L/gdocs.cfm?agencynumber=440); or,
- <u>The Department's website at:</u>
 https://www.deq.virginia.gov/Programs/Water/Laws,Regulations,Guidance/Guidance/MonitoringAssessmentGuidance.aspx

Contact Information:

Please contact Sandra Mueller, Manager of the Office of Water Monitoring and Assessment at sandra.mueller@deq.virginia.gov, or via phone at (804) 698-4324 with any questions regarding the application of this guidance.

Certification:

As required by Subsection B of § 2.2-4002.1 of the APA, the agency certifies that this guidance document conforms to the definition of a guidance document in § 2.2-4101 of the Code of Virginia.

Disclaimer:

This document has been developed based on Virginia's Water Quality Standards Regulation (9 VAC 25-260), with amendments approved by the State Water Control Board resulting from iterative Triennial Reviews or periodic rulemakings. It is provided as guidance and, as such, sets forth standard operating procedures for the agency. However, it does not mandate nor prohibit any particular method for the analysis of data, establishment of a wasteload allocation, or establishment of a permit limit. If alternative proposals are made, such proposals should be reviewed and accepted or denied based on their technical adequacy and compliance with appropriate laws and regulations.

Table of Contents

| Part I | Introduction | P.3 |
|----------|--|------------------------|
| Part II | Background | P.3 |
| Part III | Authority | P.3 |
| Part IV | Definitions | P.4 |
| Part V | Guidance A. Sources for Lakes and Reservoirs Listed in the Table in 9 VAC 25-260-187 B. Basis for Nutrient Criteria Assignment by Fishery Type and Nutrient Ecoregion in Section 187.B C. Monitoring C.1 Determination of Section 187 Lake/Reservoir Boundaries C.2 Guidelines for identification of lake/reservoir zones for assessment C.3 Sampling littoral zone and coves and inlets C.4 Determination of stratification C.4 Monitoring period, frequency of sampling, and location of monitoring stations C.5 Parameter Selection for Lab Analysis C.6 Field Measurements D. Assessment D.1 Assessment of nutrient criteria for aquatic life (fishery) use impairments D.2 Assessment of dissolved oxygen, temperature and pH criteria for aquatic | P.5 P.5 P.6 |
| | life use impairments E. Process for confirmation of use impairments when nutrient criteria are exceeded D. Lake Selection E. Additional Information List of Tables | P.14 P.105 P.106 |
| Table 1 | Applicable Criteria by Fishery Type and Ecoregion in Virginia | P. <u>6</u> |
| Table 2 | Minimum Required Parameter List by Type of Assessment 305(b) | P. <u>9</u> 11 |
| Table 3 | Lake Monitoring Suggested Parameter Group Codes for Samples Submitted to DCLS for Analysis | P. <u>912</u> |
| Figure 1 | <u>List of Figures</u> Virginia Nutrient Ecoregions | P. <u>5</u> |
| Figure 2 | 2 Generalized Zones along Longitudinal Gradients in Reservoirs (Wetzel, 2001) | P. <u>6</u> |
| Figure 3 | 3 General Characteristics of the Riverine, Transitional and Lacustrine Zones in Reservoirs | P. <u>7</u> |
| Figure 4 | Annual temperature cycles in stratified lakes, Wisconsin DNR (WDNR) and University of Illinois | P.10 |
| Figure 5 | Flow Chart of WQS for 187 Lakes and reservoirs | P.15 |
| | <u>Appendices</u> | |
| Append | ix I Listing of Fishery Type and Ecoregion for Man-made Lakes and Reservoirs in Virginia | P. <u>11</u> |

MONITORING AND ASSESSMENT OF LAKES AND RESERVOIRS

I. Introduction

The purpose of this guidance is to ensure that consistent and accurate processes are employed for the monitoring and assessments of lakes and reservoirs. In particular, this guidance focuses on proper data collection for implementation of the amended nutrient criteria for these waterbodies.

II. Background

The Water Quality Standards regulation was amended in August 2007 and June 2017 to add numerical and narrative criteria to protect the designated aquatic life (fishery) use of man-made lakes/reservoirs, as well as the two natural lakes in the Commonwealth, Mountain Lake and Lake Drummond, from the impacts of nutrients. The rulemakings:

- clarified that the dissolved oxygen (DO) criterion applies ONLY to the epilimnion ONLY during times of thermal stratification; at all other times DO criteria applies throughout the water column within all zones of the water body (9VAC25-260-50).
- <u>clarified that the pH criterion applies ONLY to the epilimnion ONLY during times of thermal stratification; at all other times DO criteria applies throughout the water column within all zones of the waterbody (9VAC25-260-50).</u>
- clarified that water quality assessment of the applicable nutrient criteria (chlorophyll a and total phosphorus) for lakes and reservoirs listed in Section 187 of the regulation will be based on the results of two out of three monitoring years with available data that are in agreement.
- added a process for confirmation of use impairments with the Department of Wildlife Resources (DWR, previously DGIF) when the criteria in Section 187 are exceeded (9 VAC 25-260-187, C.)
- allowed for site specific regulatory modifications to the criteria if the nutrient criteria specified for a lake or reservoir do not provide for the attainment and maintenance of the water quality standards of downstream waters (<u>9 VAC 25-260-187. D.</u>)
- the most recent Triennial Review updates also included the addition of two (2) lakes to the significant lakes list.,

This guidance is intended to:

- 1. provide additional technical information related to the development of the adopted nutrient criteria,
- 2. address when and where (temporally and spatially) within a lake or reservoir the nutrient and dissolved oxygen criteria should be applied for assessment purposes,
- <u>2.</u> make recommendations on how to determine where to monitor within a lake or reservoir to gather the data needed for assessments, and
- 3. provide information on monitoring of all lakes and reservoirs in Virginia.

When and where (temporally and spatially) within a lake or reservoir nutrient, dissolved oxygen and pH criteria should be applied for assessment purposes has been moved to DEQ's Water Quality Assessment Manual beginning with the 2022 Water Quality Assessment Guidance Manual.

III. Authority

§ 62.1-44.15(3a) of the Code of Virginia, as amended, mandates and authorizes the State Water Control Board to establish water quality standards and policies for any State waters consistent with the purpose and general policy of the State Water Control Law, and to modify, amend or cancel any such standards or policies established. Section 303(c) of the federal Clean Water Act mandates the State Water Control Board to review and, as appropriate, modify and adopt water quality standards. The corresponding federal water quality standards regulation at 40 CFR 131.6 describes the minimum requirements for water quality standards. The minimum requirements are use designations, water quality criteria to protect the designated uses and an anti-degradation policy. All of the citations mentioned describe mandates for water quality standards.

IV. Definitions

- "Algaecides" means chemical substances, most commonly copper-based, used as a treatment method to control algal growth.
- "Assessment period" refers to a "period of time (currently six years) for which data are used in a Water Quality Assessment."
- "Epilimnion" means the upper layer of nearly uniform temperature in a thermally stratified man-made lake or reservoir listed in 9 VAC 25-260-187.B.
- "Lacustrine" means the zone within a lake or reservoir that corresponds to nonflowing lake-like conditions with areas that are deeper than 3m (10 feet). The other two zones within a reservoir are riverine (flowing, river-like conditions) and transitional (transition from river to lake conditions).
- "Lake/Reservoir" means a constructed impoundment and refers to Virginia man-made lakes and reservoirs
- "Monitoring period" refers to "April 1 through October 31."
- "Monitoring year" refers to "seven months from April 1 through October 31."
- "Natural Lake" means a lake that is natural in origin. There are two natural lakes in Virginia: Mountain Lake in Giles County and Lake Drummond located within the boundaries of Chesapeake and Suffolk in the Great Dismal Swamp.
- "Publicly accessible" means any legal passage to any public waters of the state by way of contiguous designated public land.
- "Strahler Order" is a simple method of classifying stream segments based on the number of tributaries upstream. A stream with no tributaries (headwater stream) is considered a first order stream. A segment downstream of the confluence of two first order streams is a second order stream. Thus, a nth order stream is always located downstream of the confluence of two (n-1)th order streams.

In addition, the following definitions of fishery type were used in making nutrient criteria assignments based on fishery type and nutrient ecoregion as described in section V. of this guidance document:

- "Coldwater fishery" means a fishery in a man-made lake or reservoir for the year-round support of brook, brown, and rainbow trout.
- "Coolwater fishery" means a fishery in a man-made lake or reservoir for the year-round support of game fish species such as striped bass, hybrid striped bass, or walleye.

"Fertilized fishery" means man-made lakes or reservoirs managed by the Virginia Department of Game and Inland Fisheries (DGIF) with fertilizers applied as a management input for centrarchid species (for example, sunfish, crappie, and black bass) or catfish species. These lakes are generally quite small, and fish production is the primary use.

"Warmwater fishery" means a fishery in a man—made lake or reservoir for the year-round support of warmwater fish such as largemouth and smallmouth bass, sunfish and catfish, and not explicitly classified as a coldwater, coolwater or fertilized fishery.

V. Guidance

A. Sources for Lakes and Reservoirs Listed in the Table in 9 VAC 25-260-187

Current Listings: The list of lakes and reservoirs in Section 187 was developed from three Virginia DEQ sources: 1) the significant lake list for the agency (2002 targeted lake monitoring guidance), 2) the revised significant lakes list for 2006, and 3) 59 lakes and reservoirs monitored by VA DEQ between 1990 and 2003, these were included in the Academic Advisory Committee (AAC) analysis for nutrient criteria development. These are the lakes and reservoirs that DEQ has monitored previously, currently is monitoring or will be monitoring in the upcoming assessment cycle.

Future Listings: DEQ anticipates that additional lakes and reservoirs will be added to the regulation during triennial review and will propose adding to the list of Section 187.B additional lakes and reservoirs which the agency has recently monitored or included in the monitoring plan for future monitoring. Prior to the initiation of a rulemaking to add or modify a current listing in Section 187.B, staff from the Fish Division of the Virginia DGIF must be contacted to confirm the appropriate fishery type for that particular lake/reservoir.

Removal from List: In rare instances, DEQ may receive a request to remove a lake/reservoir from Section 187.B. Removal of a lake/reservoir would be subject to the DEQ Public Participation Guidelines, state Administration Process Act requirements and EPA approval.

B. Basis for Nutrient Criteria Assignment by Fishery Type and Nutrient Ecoregion in Section 187.B

The table in Section 187.B of the amendments provides the numerical chlorophyll *a* and total phosphorus criterion applicable to that particular lake/reservoir. It is simplified in this guidance for reference (Table 1), but the actual Section 187.B table should be utilized for agency monitoring purposes to ensure that updated information is being used.

Virginia Nutrient Ecoregions: The following three aggregate nutrient ecoregions developed (see below Figure 1) by the Environmental Protection Agency (EPA) were used in development of the nutrient criteria.

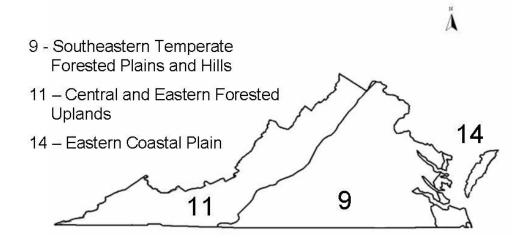


Figure 1 Virginia Nutrient Ecoregions

Listing of Fishery Type and Ecoregion for Each Man-made Lake/Reservoir: Appendix I summarizes a known name applicable to a particular body of water, city or county location of the water body, fishery type, ecoregion and name of the USGS topographic map.

Fishery Type Assignments: Pages 10 - 11 and 16 - 33 of the AAC January 2005 Report http://www.deq.virginia.gov/export/sites/default/wqs/pdf/AAC05report.pdf discuss the use of fishery data by ecoregion and fishery type for setting criteria for chlorophyll *a* and total phosphorus.

Applicable Criteria by Fishery Type and Ecoregion: Table 1 (below) provides the candidate criteria recommended by the AAC July 2005 Addendum One to the January Report http://www.deq.virginia.gov/export/sites/default/wqs/documents/Nutrient_Criteria/AAC_Report_Addendum_5_26_05.doc to accommodate fishery recreation and protect aquatic life.

Table 1. Applicable Criteria by Fishery Type and Ecoregion in Virginia

| Fishery | Warm- | Cool- | Cold- | Managed / | Warm- | Cool-water | Cold- | Managed / |
|------------|-------|-------|---------------------|------------|------------------------|------------|---------|------------|
| Type | water | water | water | Fertilized | water | | water | Fertilized |
| | | | (trout) | | | | (trout) | |
| Eco-region | | chl-a | (μg/L) ^a | | TP (μg/L) ^b | | | |
| | | | | | | | | |
| 11 | 35 | 25 | 10 | | 40 | 20 | 10 | |
| 9 | 35 | 25 | | 60 | 40 | 30 | | 40 |
| 14 | 60 | 25 | | | 40 | 20 | | |

^a Chl-a are 90th percentile values representative of the April – October period.

C. Monitoring

C.1. Determination of Section 187 Lake/Reservoir Boundaries

Description of Lake/Reservoir boundaries: The nutrient criteria only apply in the lacustrine zone of the lakes/reservoirs listed in Section 187 i.e. "Water Quality Standards" 9-VAC 25-260-187. The other two zones within a lake/reservoir are riverine (flowing, river-like conditions) and transitional (transition from river to lake conditions). Lakes and reservoirs usually have these three zones along a longitudinal gradient (See Figure 2.). For assessment purposes, DEQ defines the lacustrine zone as the area of the lake where the depth is greater than 3 meters (10ft).

The littoral zone of a lake/reservoir is often described as the near shore area where sunlight penetrates all the way to the sediment and allows aquatic plants to grow. It is sometimes defined as a shallow area approximately three meters or less deep extending from the shoreline lake ward, but it depends on water clarity, light transmission and where rooted plants can grow. Therefore, no sampling should be done where there are rooted aquatic plants during the growing season. Chlorophyll *a* or total phosphorus data collected at less than 3 meters (10 ft.), e.g. within the littoral zone will not be used in the assessment for impairment due to nutrients.

^b TP is the median values representative of the April – October period.

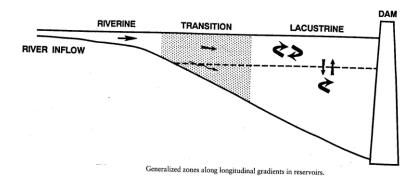


Figure 2 Generalized Zones along Longitudinal Gradients in Reservoirs (Wetzel, 2001)

The riverine zone is located at the most upstream sections (near the inlets) of lakes and reservoirs and displays "river-like" flow characteristics. At the riverine end of the lake/reservoir, thermal stratification tends to be unstable and turbidity and sedimentation rates are higher than downstream in the lacustrine zone. The transition zone is deeper than the riverine zone and flows are generally slower. The lacustrine zone behaves most like a lake, where thermal stratification would most likely occur (from late spring to early fall.) There may be arms of the lake/reservoir that are considered lacustrine, exhibiting nonflowing, lake-like conditions. In this scenario, the lake monitoring team should use their best professional judgment in the assessment of arms, coves, etc.

In small, shallow (less then 3m in depth (10ft)) lakes and reservoirs where the classic lacustrine, transition and riverine zones are not pronounced, the lacustrine zone and nutrient criteria in Section 187 of the water quality standards regulation apply in a representative area of the water body.

Figure 3, taken from Kimmel and Groeger (1984), illustrates the transition from a riverine to lacustrine environment in lakes and reservoirs along a longitudinal gradient and describes the differences in the characteristics of these three zones.

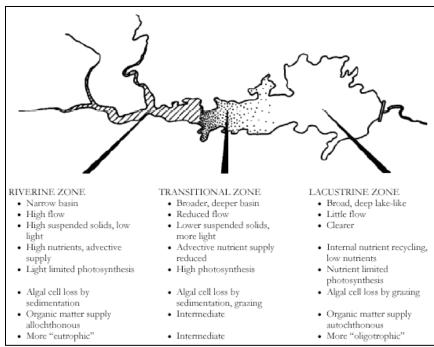


Figure 3 General Characteristics of the Riverine, Transitional and Lacustrine Zones in Reservoirs

C.2. Guidelines for identification of lake/reservoir zones for assessment

For the assessment of nutrients, dissolved oxygen for lakes and reservoirs sampled during the previous six years of targeted lake/reservoir monitoring, regional monitoring staff will:

- Identify lakes/reservoirs where algaecides are used during DEQ's monitoring period so assessment staff will know to use the total phosphorus criterion as well as chlorophyll *a*,
- All sample collections and field measurements should be made in the deepest mid-channel of any zone, cove or inlet within a lake/reservoir's boundary
- Identify station location (with all associated ID's i.e. CEDS) where:
 - chlorophyll a and total phosphorus (if documented use of algaecide) samples were collected in the lacustrine zone (greater than 3 meters (10ft.).
 - dissolved oxygen/<u>pH</u>/temperature profile measurements were recorded anywhere in the lake/reservoir.

Description of lacustrine boundaries:

- 1. The lacustrine zone is the area that corresponds to non-flowing, lake-like conditions, which is usually the deepest part of the lake/reservoir, typically 3m (10ft) or deeper, where stratification normally occurs from spring through fall. (If a lake has a round shape, the lacustrine zone may be in the center of the lake. If the lake is shallow (less than 3m), without defined depths, sample in a representative portion of the lake/reservoir)
- 2. The upper boundary of the lacustrine zone is where a slope and broadening of the basin begins.

The other two zones of a lake include; *Transition*: The transition zone falls between the upper end of the lacustrine zone and the lower end of the riverine. *Riverine*: Depths less than one-third of the depth of the upper boundary of the lacustrine zone can be assumed to be located within the riverine zone at the upper end of the impoundment.

C. 3. Sampling littoral zone and coves and inlets.

Sampling near-shore or littoral zones (depths less than 3 meters (10ft)) should be avoided when sampling for nutrients in Section 187 waters; data collected from the littoral zone of a lake/reservoir by agency staff or outside groups will not be used for assessment of nutrients and possibly dissolved oxygen (DO) (see Section D.1). All other parameters apply throughout a lake/reservoir.

The perimeters of irregular lakes or reservoirs are often characterized by various types of inlets. For the purpose of this guidance, two types of inlets are differentiated:

- **Riverine** tributary inlets are defined as inlets with well-defined channels produced by the inflow of a tributary stream of 2nd or higher Strahler order. Waters in these inlets are likely to be more characteristic of the inflowing stream than of the receiving lake, and should not be sampled during monitoring events.
- Coves (including arms and fingers) are defined as inlets that are longer than they are broad. They should only be sampled from the center of their channel and only when their depth is greater than 3 meters (10 ft).

C. 4. Determination of stratification

During periods of stratification of the lakes/reservoirs listed in Section 187, attainment of the minimum dissolved oxygen criterion is only assessed in the epilimnion at monitoring stations where stratification is observed. Dissolved oxygen criteria do not apply below the epilimnion during thermal stratification. The usual procedure is to plot temperature vs. depth to determine where a slope occurs in the temperature/dissolved oxygen profile measurement.

In deeper lakes or reservoirs, it may be possible to use the classical textbook definition of lake stratification developed for natural lakes if the temperature profile meets the following definition for a thermocline https://docs.ncb/html/ the temperature decrease reaches 1 degree C or more per meter of descent. If the thermocline https://docs.ncb/html/ the temperature decrease is less than 1°C for each meter of descent), then it is not considered to be thermally stratified. However, many lakes/reservoirs are shallow, often less than twenty feet deep, and exhibit stratification but do not meet the "classical" 1 degree C per meter of descent definition of stratification. In such situations, staff will need to use best professional judgment to determine whether a lake/reservoir is exhibiting stratification by sampling the entire water column to determine stratification or a measurable slope in temperature change. Examples of annual temperature cycles in stratified lakes are given in Figure 4.

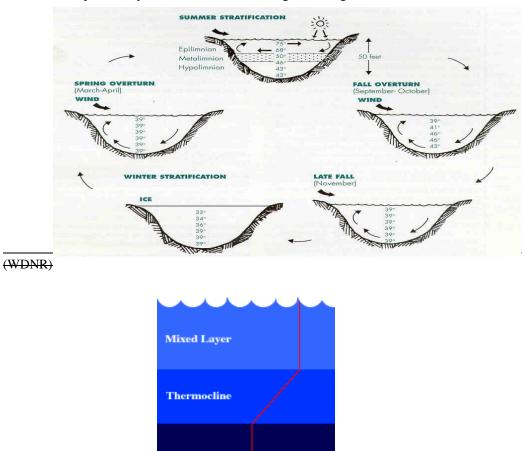


Figure 4 Annual temperature cycles in stratified lakes, Wisconsin DNR (WDNR) and University of Illinois

(University of Illinois)

Deep Water

Temperature

C. 5. Monitoring period, frequency of <u>nutrient</u> sampling, and location of monitoring stations

A monitoring year is considered to be April 1 through October 31 with a monthly sampling frequency during one calendar year. Man-made lakes/reservoirs listed in Section 187 must be sampled with one or more <u>nutrient</u> observations per month for at least six of the seven sampling months within the same calendar year to be considered a valid monitoring year. Based on regional prioritization and available resources, each Section 187 listed lake/reservoir should have two monitoring years within the six year Assessment Cycle data window. The regional office should schedule a second year of monitoring for a lake/reservoir, within the same assessment window in order to verify the impairment. Assessment is based on the two most recent monitoring years that data are available within the assessment window. If the water body is sampled with one or more <u>nutrient</u> observations per month for less than six of the seven sampling months, the water body is considered to have insufficient data for assessment and sampling is required in a subsequent year, preferably the following year. Nutrient collections at the monitoring frequency of once per month during six of seven consecutive months (April 1 — October 31) within one calendar year during the Assessment Cycle (six years) will continue. However, there are two situations where additional sampling should be done in a subsequent year:

- If sampled for fewer than six of the seven sampling months within a calendar year, the lake or reservoir is placed in Category 3 (insufficient data) for assessment purposes and sampling is conducted in the next calendar year.
- A third year of monitoring may be required if the previous two years result in differing assessment statuses. This monitoring should be done as soon as resources allow.

Sampling location in lacustrine zone: The number of monitoring stations within the lacustrine zone depends on the size and shape of the lake or reservoir. The 2001 edition of the North American Lake Association's "Managing Lakes and Reservoirs" is a good reference to use to determine location of monitoring stations. If it is a shallow (under 3meters (10ft.)) lake/reservoir, there might be only one station sampled per monthly visit. The monitoring station should be placed in the deepest part of the lake/reservoir either near the dam in reservoirs or in the deep center portion of natural lakes, with collections monthly over the seven month period of April through October.

Only data from the lacustrine portion of the lake/reservoir, down to a depth of one meter will be assessed for attainment of the chlorophyll a and total phosphorus criteria. That should not preclude regional sampling for nutrients in the riverine and transition zones or coves and arms or the littoral zone as new nutrient criteria are being developed for wadeable waters.

C. 6. Parameter Selection for Analysis

Minimum parameter lists and monitoring frequency are identified by lake/reservoir monitoring assessment goal (Table 2). Regional offices may elect to have the laboratory analyze samples for additional parameters to meet other regional needs. For example, some regional offices with significant VPDES discharges to a lake/reservoir might elect to run biochemical oxygen demand and suspended solids. For 305(b) assessment purposes, the recommended minimum parameter list is dissolved oxygen, pH, Chlorophyll a, temperature, bacteria, nutrients, conductivity and salinity (where appropriate). To determine trophic status or potential need for regulatory designation as a nutrient enriched water, the following parameters need to be collected: conductivity, Secchi disk depth, chlorophyll a, dissolved oxygen/temperature depth profile, total nitrogen, total phosphorus and orthophosphorus. The recommended parametric coverage for toxicity assessment is: ammonia, pesticide/herbicide scan and metals scan in sediments. Table 3 lists lake/reservoir monitoring parameter group codes for samples submitted to the state laboratory (DCLS) for analysis.

Table 2. Minimum Required Parameter List by Type of Assessment 305(b):

Dissolved Oxygen - Entire profile top to bottom-(Epilimnion assessed only if stratified or 0.3 meter below surface if not stratified)

- pH Entire profile top to bottom
- Temperature Entire profile top to bottom
- E. coli (0.3 meters below surface)
- Conductivity
- Salinity (where appropriate) Trophic State/Nutrient Enrichment
- Secchi Disk Depth
- Chlorophyll a (0.3 meters or up to 1 meter below surface)
- Dissolved Oxygen/Temperature Depth Profile
- Total Phosphorous
- Total Orthophosphorous
- Total Nitrogen
- Nitrite (NO²)
- Nitrate (NO³)
- Ammonia Concentrations in water

Table 3. Lake Monitoring Suggested Parameter Group Codes for Samples Submitted to DCLS for Analysis

- Field DO (concentration and % saturation) -, pH, Conductivity, Temperature
- INUTL- Ammonia TKN, TP (0.01) which is low range and needs to be preserved
- NUT4 NO², NO³, OP
- **FCHLR-**Chlorophyll a
- **EC4 ECQT10** E.Coli
- FCMFECQENT E.Coli, Fecal Coliform, Enterococci (for Lake Trend stations only)
- **TPLL** Total Phosphorus
- LAKE-2 Ammonia, Total Nitrogen, Orthophosphorus, Nitrite plus Nitrate

C. 7. Field Measurements

Field measurements at each sampling station should include a temperature, dissolved oxygen (concentration and % saturation) <u>and pH</u> profile (beginning at 0.3 meter below surface using a combined temperature-<u>pH</u>-dissolved oxygen meter). Field measurements should also include conductivity and Secchi depth. All of these field measurements, including the dissolved oxygen/temperature/pH depth profile data, should be entered into the <u>CEDS Water Quality Monitoring database</u>.

D. Assessment

Two years of monitoring data must be used for assessment of nutrient criteria. If assessment results for two years conflict with each other, then that water body will be categorized as having insufficient data (Assessment Category 3) and a subsequent monitoring year will be required. In such cases, an assessment determination for nutrients will be based on the results of two out of the three monitoring years that are in agreement. If a third year of data is needed, monitoring should occur as soon as feasible but within one six-year assessment data window.

Implement Amendments in 305(b)/303(d) integrated report: This guidance explains how nutrients and dissolved oxygen data collected will be assessed. (If monitoring data are available for assessment of lakes and reservoirs not captured in recent amendments, the nutrient criteria would not be applicable to such a water body and the water body would not be assessed for nutrients. However, the methodology described in this section for assessment of dissolved oxygen criteria would be applicable.)

Both DO and nutrient data (chlorophyll a and also total phosphorus with documented use of algaecides at any time during the monitoring period of April to October) are assessed for aquatic life use. Bacterial data are used to assess recreational use. Observations regarding nuisance algal or plant growths or discolored

water are assessed using the general standard as the basis; the recent criteria amendments for lakes/reservoirs did not modify these existing criteria.

Trophic State Index (TSI) replaced by regulatory nutrient criteria in 2008 305(b) assessment report for Section 187 lakes: The assessment guidance for 2006 reflected the combined TP (total phosphorus)/DO (dissolved oxygen) TSI approach of assessing non-187 lakes for nutrients which EPA found to be an acceptable method in lieu of regulatory nutrient criteria. Beginning with the 2008 assessment report, the regulatory nutrient criteria, to be determined for Section 187 waters only, replaced the TSI approach for Virginia Section 187 lakes/reservoirs. Since modifications were made to the dissolved oxygen criteria for lakes/reservoirs listed in Section 187, where nutrient criteria were developed, the use of TSI for determining natural dissolved oxygen impairment of the waters in Section 187 will no longer be applicable for future assessments in Section 187 waters. TSI will ONLY be used in non-187 lakes when related to DO exceedances.

When to Apply TSI: (in non Section 187 lakes ONLY) Secchi Depths (SD), Chlorophyll a (CA), and Total Phosphorus (TP) will be calculated only on stratified lakes using aggregated station data in the epilimnion from mid June through mid September (at 0.3 m for TP and CA).

A tropic state index value of 60 or greater for any one of the 3 indices will indicate that nutrient enrichment from anthropogenic sources are adversely interfering, directly or indirectly, with the designated uses. A TSI value of 60 corresponds to a CA concentration of 20 ug/l, a SD of 1 meter, and a TP concentration of 48 ug/l.

```
Following are the TSI equations:
```

```
\begin{split} &TSI(SD) = 10(6 - (\ln SD / \ln 2)) \\ &TSI(CA) = 10(6 - ((2.04 - 0.68 \ln CA) / (\ln 2))) \\ &TSI(TP) = 10(6 - ((\ln (48 / TP)) / (\ln 2))) \end{split}
```

```
SD = meters
CA = ug/l
TP = ug/l
```

The following rules apply:

- 1. Do not calculate chlorophyll a in TSI lakes that are treated with algaecides.
- 2. The Chlorophyll a TSI will normally be the preferred indicator in un treated lakes.
- 3. Assume that typical Virginia freshwater lakes and reservoirs are phosphorus limited.
- 4. Do not use the secchi depth index in the assessment if it is much larger than the CA and TP indices in the same assessment unit (prevalence of inorganic matter).
- 5. The appropriate TSIs should be calculated based on all summer sample data collected in the segment using the spreadsheet that has been developed for easier data processing.

For each monitoring station, if one or more of the TSIs ≥ 60, the lake/reservoir will be assessed as impaired partially due to one or more pollutants from anthropogenic sources. The assessment unit or entire lake/reservoir will be placed in category 5A for TMDL development.

For each monitoring station, if each of the TSIs < 60, the lake/reservoir will be assessed as impaired due to pollution from natural sources and placed in category 4C. A TMDL is not needed for the assessment unit represented by the monitoring station(s) and appropriate DO criteria will be developed for the hypolimnion.

Based on the results of calculating TSI indices, the reservoir trophic status will be assigned in the Assessment Database (ADB) See Table 4.

Table 4. Trophic Index and ADB Categories in Virginia

| | rropine index | | | | | | | |
|----------------|-----------------------------|--------------|--|--|--|--|--|--|
| Trophic State | Carlson Trophic State Index | ADB Category | | | | | | |
| Hypereutrophic | 80 100 | 5A | | | | | | |

| Trophic State | Carlson Trophic State Index | ADB Category |
|---------------|-----------------------------|----------------|
| Eutrophic | 60 Less than 80 | 5A |
| Mesotrophic | 40 Less than 60 | 4 C |
| Oligotrophic | 0 Less than 40 | 4 C |
| Unknown | Insufficient Data | 3A |

Non agency data for non 187 lakes/reservoirs

DEQ will potentially follow up with agency monitoring, however data that are older than the six year Assessment Cycle data window will not be considered for agency follow up unless previously listed. Additionally, to be considered for follow up monitoring, water parameters associated with numeric standards must have observed effects and stratification must be determined and noted.

D. 1. Assessment of nutrient criteria for aquatic life (fishery) use impairments

Assessment for aquatic life (fishery) use of Virginia man made lakes and reservoirs for chlorophyll a and total phosphorus (if documented algaecide use): The nutrient criteria only apply in the lacustrine zone of man made lakes and reservoirs listed in Section 187 of the water quality standards regulation. If total phosphorus or chlorophyll a data are collected outside the lacustrine zone in the riverine or transitional zone, the data from these two zones cannot be used in the assessment for lake/reservoir impairment due to nutrients. In addition, the nutrient criteria cannot be used for assessment of lakes and reservoirs that are not listed in Section 187 of the regulation.

The regional office staff will base their determination of algaecide use on discussions with the lake owner and/or DEQ monitoring staff observations of algaecide applications during their monitoring runs. (The intent is to use both chlorophyll a and total phosphorus when algaecides are applied within any zone of the reservoir.)

Section 187 of the water quality standards regulation specifically states that assessment of nutrient data is based on two monitoring years where data are available and that nutrient data from these two monitoring years are assessed separately. The aquatic life (fishery) use of the entire water body listed in Section 187 is considered impaired for nutrients if the criterion for either chlorophyll *a* or total phosphorus is exceeded in each of the two most recent monitoring years. (Note: total phosphorus data is used only if there is documentation of algaecide use during the monitoring period). Chlorophyll *a* and total phosphorus observations will be pooled at one meter or less for all months and all stations between April and October of any given year. (Note: Only observations collected at stations where depth is greater than 3 meters (10 ft) will be assessed.) The 90th percentile of pooled chlorophyll *a* data is the value used to compare to the criterion for a particular lake/reservoir. The calculated median value is used to assess against the criterion for pooled total phosphorus data.

Assessment for aquatic life (fishery) use for nutrients in the two natural lakes: Assessments of the two natural lakes in the special standards section will follow the guidelines above for chlorophyll a and total phosphorus for two monitoring years except that orthophosphate P rather than total phosphorus applies to Mountain Lake.

Use of citizen and other external data: In order to use citizen data in assessments for nutrient impairments, the collector must provide documentation that the data meet QA/QC requirements for chlorophyll a and total phosphorus (orthophosphate P for Mountain Lake) and that the location of the sampling was within the lacustrine portion of the lake/reservoir and outside the littoral (near shore) zone.

D. 2. Assessment of dissolved oxygen, temperature and pH criteria for aquatic life use impairments

The dissolved oxygen, temperature and pH criteria are based on the appropriate criteria established for that class of waters in Section 9 VAC 25 260 50. This information is used for assessment of aquatic life use.

The 10.5% rule is applicable to assessments for the minimum criterion of dissolved oxygen, and criteria for temperature and pH at each station in all lakes/reservoirs in Section 187 and the two natural lakes in Section 310 "ec" and "dd" for which nutrient criteria have been adopted.

The minimum dissolved oxygen criterion will be assessed from all dissolved oxygen water monitoring observations at each station within the monitoring period. The assessment will be based on observations from the epilimnion if thermally stratified or throughout the water column if not stratified. Data from individual stations can be pooled and then assessed for the whole lake or individual stations can be assessed independently and the lake segmented for assessment, this will be a regional call. Two or more exceedances for data sets containing less than 10 samples or greater than 10.5% exceedances for larger data sets are required before a water body is listed as impaired for the minimum dissolved oxygen criterion (Figure 5) (generally 4 mg/l for most freshwater lakes and reservoirs) under §§ 62.1–44.19:5 and 7 of the Code of Virginia.

WOS §187 LAKE Yes No Assess for Nutrient Criteria DO pН Algaecide Application ? All samples (normally 2 All samples during years) during assessment period assessment period No Yes Chlorophyll a Sample epilimnion Total Phosphorus Compare each applied<u>only</u> when documented use of algaecides during DEQ if stratified or if not stratified observation vs sample whole water column min and max for class monitoring period (April-Oct.) Assess 2 most Compare each recent monitoring yrs separately observation Assess 2 most vs min. DO criteria Does the data set recent monitoring contain 2 or more excursions yrs separately and Monitor-yr period April-Oct min. of 1 sample/mos. > 10.5% Does the dat a set contain excursions of total samples? 2 or more excursions and > 10.5% excursions of total in 6/7 mos. to use data Monitor-yr period samples? otherwise additional April-Oct sampling required min. of 1 sample/mos. No Water is not impaired in 6/7 mos. to use data otherwise additional No for pH sampling required Water is not impaired for DO Pool all data to 1 meter in lacustrine zone Pool all data to 1 meter in Water is impaired for lacustrine zone Water is impaired pН Compare 90th percentile for DO vs criteria Compare median vs criteria Evaluation of Is the criterion exceeded? Impairment Source Is the criterion exceeded WQS §187 Lake ? Water is not impaired indicator = Chlorophyll a TSI evaluation for Water is not impaired Yes natural DO indicator = Total Phosphorusimpairment Water is impaired Refer to nutrient indicator = Chlorophyll a Criteria Assessment 303d Category = 5A OrWater is impaired Category 4C after TSI > Criteria indicator = Totale valu ation Phosphorus No Yes Source of Source of Impairment other Impairment is than nutrients nutrients 303d Category = 4C 303d Category = 5A

Figure 5 Flow Chart of WQS for 187 Lakes/reservoir

E. Process for confirmation of use impairments when nutrient criteria are exceeded

The amendments added a process for confirmation of the aquatic life (fishery) use impairments via a consultation with the Virginia Department of Game and Inland Fisheries (VDGIF) when the nutrient criteria in Section 187.B are exceeded. Where the nutrient criteria are exceeded but the designated uses of the water body are being attained, the water will still be considered impaired in accordance with § 62.1–44.19.5 of the Code of Virginia until site specific criteria are adopted and become effective in order to remove the lake/reservoir from the impaired waters list.

Consultation Process with VDGIF: When DEQ determines that the applicable nutrient criteria in Section 187.B of the water quality standards regulation for a specific lake/reservoir are exceeded, the DEQ central office water quality standards program coordinator, or his/her designee, may contact the VDGIF Regional Fisheries Manager regarding the status of the fishery in determining whether or not the designated use for that water body is currently being attained. Since the nutrient criteria for lakes/reservoirs were developed using water chemistry data from those lakes/reservoirs where VDGIF biologists rated the fishery as good or excellent, documentation should support this level of fishery. Appropriate documentation for confirmation of maintenance of the designated fishery use would include the most recent information available on:

- catch per unit effort of specific size classes of managed fish populations
- population size structure
- observations or records regarding changes in fishing use or
- general trends in community structure.

DEQ procedure for developing lake/reservoir specific criteria: The process for developing lake/reservoir specific chlorophyll a and/or total phosphorus criteria is as follows:

- For each parameter, pool (as described at http://www.deq.virginia.gov/wqs/pdf/AAC05report.pdf in the https://www.deq.virginia.gov/wqs/pdf/AAC05report.pdf lake/reservoir over all sampling observations made between April and October for two years or two of the three most recent years of monitoring data.
- For total phosphorus use the statistics (median values) described in the referenced AAC Report 2005 and for chlorophyll *a use* the statistics (90th percentile values) described at http://www.deq.virginia.gov/wqs/AAC%20Report%20Addendum%205-26-05.doc the AAC 2005 Report Addendum 1.
- Initiate a rulemaking to amend the water quality standards regulation to adjust an existing nutrient criterion in cases where the regulatory nutrient criterion is exceeded but the fishery is documented via consultation with VDGIF as good or excellent.

D. Lake Selection

Source List of Lakes: 9VAC25-260-187 (Section 187) now serves as the source list of lakes for prioritization and selection for monitoring by DEQ. The current list can also be found as Appendix H of DEQ's Water Quality Assessment Guidance Manual. Significant lakes are defined as "All publicly accessible lakes that are either public water supplies or 100 acres or more in size." This definition includes the federally owned lakes that meet these criteria, but other federally owned lakes are excluded from the agency's Lake Monitoring Program. Under the current (2018) classification, 123 reservoirs and 1 lake are included in the prioritization list. Seventy-five (75) of these are identified as Public Water Supply (PWS) sources. Only one of Virginia's two natural lakes, Lake Drummond within the Great Dismal Swamp National Wildlife Refuge, is currently included in the prioritization list. The other, Mountain Lake (48 acres), is privately owned and is intensively monitored by the University of Virginia.

Periodic Updates to the List: It is the responsibility of each region to periodically review Section 187 of the Virginia Water Quality Standards (WQS) and coordinate updates to the list with Central Office. Although this list may be updated and change slightly from one two-year assessment cycle to the next, most major reservoirs and lakes meet the criteria for inclusion and are monitored on a permanent basis. The mapping

precision provided by Geographic Information Systems (GIS) has also resulted in more accurate area determinations, which may influence the inclusion or not of small reservoirs. An improved WQS layer, better representing all of the significant and assessed lakes in the state, was completed in 2018 using the high resolution National Hydrography Dataset. This layer will be used to more efficiently complete assessments for the Integrated Report, as well as to provide information to the public through internet mapping applications.

<u>Prioritization for Monitoring: All lakes must be publicly accessible to be considered for monitoring resources.</u> After the lakes are prioritized, each region determines how many lakes they have resources to monitor in any given year.

<u>Documentation of Alternative Basis for Selection for Monitoring: Section 187 is a starting point for prioritizing lakes in need of monitoring, but it is not intended to prevent a region from using a different approach if required by a unique circumstance, i.e. citizen concerns over recreation impacts in public lakes.</u>

E. Additional Information

All Virginia DEQ and AAC referenced reports can be found at http://www.deq.state.va.us/wqs/rule.html#NUT2

APPENDIX I

Listing of Fishery Type and Ecoregion for Man-made Lakes and Reservoirs in Virginia

| Man-made Lake/Reservoir Name | DEQ Region | Location | Fishery Type | Ecoregion | USGS 1:24,000 Topo Map Name |
|--|-----------------------------|--------------------------------|-------------------------|-----------|--------------------------------|
| Able Lake | Northern | Stafford County | Warmwater | 9 | Stafford |
| Airfield Pond | Tidewater | Sussex County | Warmwater | 9 | Manry |
| Amelia Lake | Piedmont | Amelia County | Warmwater | 9 | Chula |
| Aquia Reservoir | | | | | |
| (Smith Lake) | <u>Northern</u> | Stafford County | Warmwater | 11 | Stafford |
| Bark Camp Lake (Corder Bottom Lake, Lee/Scott/Wise Lake) | Southwest | Scott County | Warmwater | 11 | Fort Blackmore |
| | X 7 11 | Albemarle | *** | 0 | G . |
| Beaver Creek Reservoir Beaverdam Creek | <u>Valley</u> | County | Warmwater | 9 | Crozet |
| Reservoir (Beaverdam Reservoir) Beaverdam Reservoir | Blue Ridge Northern | Bedford County Loudoun County | Warmwater Warmwater | 11 9 | Stewartsville Leesburg |
| Bedford Reservoir | Blue | Ž | | | |
| (Stony Creek Reservoir) | Ridge | Bedford County | Warmwater | 11 | Peaks of Otter |
| Big Cherry Lake | Southwest | Wise County | Warmwater | 11 | East Stone Gap |
| Breckenridge Reservoir | Northern | Prince William County | Warmwater | 9 | Joplin |
| Briery Creek Lake | <u>Piedmont</u> | Prince Edward County | Warmwater | 9 | Hampden Sydney |
| Brunswick Lake | Diadmont | Brunswick | Wammaratan | 9 | Smalrov Oudinous |
| (County Pond) Burke Lake | <u>Piedmont</u> Northern | County Fairfax County | Warmwater Fertilized | 9 | Smokey Ordinary Fairfax |
| Durke Lake | Blue | Fairtax County | rennized | 9 | Fairiax |
| Carvin Cove Reservoir | Ridge | Botetourt County | Warmwater | 11 | Daleville/Roanoke |
| Cherrystone Reservoir | Blue Ridge | Pittsylvania County | Warmwater | 9 | Chatham |
| Chickahominy Lake | Piedmont | Charles City County | Warmwater | 9 | Walkers |
| Chris Green Lake | Valley | Albemarle County | Warmwater | 9 | Luray |
| Claytor Lake | <u>Blue</u> <u>Ridge</u> | Pulaski County | Coolwater | 11 | Dublin/Radford South |
| Clifton Forge Reservoir (Smith Creek Reservoir) | <u>Blue</u> <u>Ridge</u> | Alleghany County | Warmwater | 11 | Clifton Forge |
| Coles Run Reservoir | <u>Valley</u> | Augusta County | Coldwater | 11 | Big Levels |
| Curtis Lake | Northern | Stafford County | Fertilized | 9 | Storck |
| Diascund Creek Reservoir | Piedmont | New Kent County | Warmwater | 9 | Walkers |
| Douthat Lake | Valley | Bath County | Coolwater | 11 | Healing Springs |
| Elkhorn Lake | Valley | Augusta County | Coldwater | 11 | Stokesville |
| Emporia Lake (Meherrin Reservoir) | Piedmont | Greensville County | Warmwater | 9 | Emporia |

| Fairmatana Laka | Blue Bidge | Honey County | Wamayyatan | 11 | Dhilmott I also |
|---------------------------------------|-------------------|---------------------------|--------------|----------|--------------------|
| Fairystone Lake | Ridge | Henry County Chesterfield | Warmwater | 11 | Philpott Lake |
| Falling Creek Reservoir | Piedmont | County | Warmwater | 9 | Drewrys Bluff |
| Tuning Creek Reservoir | <u>r redinone</u> | County | vv armivater | | Simon/Boyd |
| Fluvanna Ruritan Lake | Valley | Fluvanna County | Fertilized | 9 | Tavern |
| | | Nottoway/Bruns | | | Danieltown/Blacks |
| Fort Pickett Reservoir | Piedmont | wick County | Warmwater | 9 | tone East |
| | Blue | • | | | |
| Gatewood Reservoir | <u>Ridge</u> | Pulaski County | Warmwater | 11 | Longspur/Pulaski |
| Georges Creek Reservoir | <u>Blue</u> | Pittsylvania | | | |
| (Gretna Lake) | <u>Ridge</u> | County | Warmwater | 9 | Gretna |
| Goose Creek Reservoir | Northern | Loudoun County | Warmwater | 9 | Leesburg |
| Graham Creek Reservoir | | | | | |
| (Elon Waterworks | <u>Blue</u> | | | | |
| Reservoir) | <u>Ridge</u> | Amherst County | Warmwater | 9 | Lynchburg |
| Great Creek Reservoir | Piedmont | Lawrenceville | Warmwater | 9 | Alberta |
| | | Charles City | | | |
| Harrison Lake | Piedmont | County | Warmwater | 9 | Westover |
| Harwoods Mill | | | | | |
| Reservoir | <u>Tidewater</u> | York County | Warmwater | 14 | Poquoson West |
| | | Washington | | | |
| Hidden Valley Lake | Southwest | County | Warmwater | 11 | Brumley |
| | Blue | | | | |
| Hogan Lake | Ridge | Pulaski County | Warmwater | 11 | Pulaski |
| | | Appomattox | | | |
| Holiday Lake | Piedmont | County | Warmwater | 9 | Holiday Lake |
| Y | G .1 | 0 1 0 | *** | 1.1 | Chatam |
| Hungry Mother Lake | Southwest | Smyth County | Warmwater | 11 | Hill/Marion |
| Hunting Dun Dagaryair | Northern | Spotsylvania County | Warmwater | 9 | Chancellorsville |
| Hunting Run Reservoir J. W. Flannagan | Northern | Dickenson | w armwater | <u> </u> | Chancehorsvine |
| Reservoir | Southwest | County | Coolwater | 11 | Clintwood/Haysi |
| Reservoir | Bouthwest | County | Coorwater | 11 | John H. Kerr Dam/ |
| | | | | | Tungsten/Clarksvil |
| Kerr Reservoir, Virginia | | | | | le |
| portion | Blue | | | | South/Clarkesville |
| (Buggs Island Lake) | Ridge | Halifax County, | Coolwater | 9 | North |
| | Blue | - | | | |
| Keysville Reservoir | <u>Ridge</u> | Charlotte County | Warmwater | 9 | Eureka/Keysville |
| | | Albemarle | | | |
| Lake Albemarle | <u>Valley</u> | County | Warmwater | 9 | Crozet |
| | | | | | Lake Anna |
| | X7 | , | | ^ | East/Lake Anna |
| Lake Anna | <u>Northern</u> | Louisa County | Coolwater | 9 | West/Mineral |
| Lake Arrowhead | <u>Valley</u> | Page County | Warmwater | 11 | Luray |
| | | Isle of Wight | | | Chuckatuck/Winds |
| Lake Burnt Mills | <u>Tidewater</u> | County | Warmwater | 14 | or |
| T.J. Cl. " | D'. 1 | Chesterfield | XX7 | 0 | Sutherland/Beach/ |
| Lake Chesdin | Piedmont | County | Warmwater | 9 | Winterpock |
| Lake Cohoon | <u>Tidewater</u> | Suffolk City | Warmwater | 14 | Windsor |
| T 1 C | Blue | W 116 G | *** | ^ | |
| Lake Conner | <u>Ridge</u> | Halifax County | Warmwater | 9 | Conner Lake |

| | | Frederick | | | |
|--|----------------------|-----------------|---------------|----------|--|
| Lake Frederick | Valley | County | Warmwater | 11 | Stephens City |
| Lake Gaston, (Virginia | Blue | Brunswick | | | South Hill |
| portion) | <u>Ridge</u> | County | Coolwater | 9 | SE/Bracey |
| | Blue | Mecklenburg | | | |
| Lake Gordon | Ridge | County | Warmwater | 9 | South Hill |
| Lake Keokee | Southwest | Lee County | Warmwater | 11 | Big Stone Gap |
| Lake Kilby | <u>Tidewater</u> | Suffolk City | Warmwater | 14 | Suffolk |
| | | Virginia Beach | | | |
| Lake Lawson | <u>Tidewater</u> | City | Warmwater | 14 | Little Creek |
| I d Monte | NT (1 | Prince William | XX | 0 | The same of the control of the contr |
| Lake Manassas | <u>Northern</u> | County | Warmwater | 9 | Thoroughfare Gap |
| Lake Meade | <u>Tidewater</u> | Suffolk City | Warmwater | 14 | Chucktuck/Suffolk |
| | Dlas | | | | Falling |
| Lake Moomaw | <u>Blue</u> Ridge | Bath County, | Coldwater | 11 | Spring/Mountain Grove |
| Lake Nelson | Riuge | Daill County, | Coldwater | 11 | Giove |
| (Nelson Lake) | Valley | Nelson County | Fertilized | 9 | Arrington |
| Lake Nottoway | <u>vuite</u> | 1 terson county | Termized | | rimgton |
| (Lee Lake, Nottoway | | Nottoway | | | |
| Lake) | Piedmont | County | Warmwater | 9 | Wellville |
| Lake Orange | Northern | Orange County | Warmwater | 9 | Orange |
| Lake Pelham | Northern | Culpeper County | Warmwater | 9 | Culpeper West |
| Lake Prince | Tidewater | Suffolk City | Warmwater | 14 | Windsor |
| Euro I Imo | 1100 ((0001 | Rockbridge | ** 42212 | | , , massi |
| Lake Robertson | Valley | County | Warmwater | 11 | Collierstown |
| | | Virginia Beach | | | |
| Lake Smith | <u>Tidewater</u> | City | Warmwater | 14 | Little Creek |
| | | | | 14 | |
| Lake Whitehurst | <u>Tidewater</u> | Norfolk City | Warmwater | | Little Creek |
| Lake Wright | <u>Tidewater</u> | Norfolk City | Warmwater | 14 | Little Creek |
| | 5. 1 | Chesterfield | *** | | ar. |
| Lakeview Reservoir | <u>Piedmont</u> | County | Warmwater | 9 | Chester |
| Laurel Bed Lake | Southwest | Russell County | Warmwater | 11 | Saltville |
| Lee Hall Reservoir | | | | | |
| (Newport News | | | | | |
| Reservoir) (City Reservoir) | Tidewater | Newport News | Warmwater | 14 | Yorktown |
| Leesville Reservoir | Blue | rewport news | vv armwater | 17 | TOIRIOWII |
| (Leesville Lake) | Ridge | Bedford County | Coolwater | 9 | Leesville |
| , , | | Virginia Beach | | <u> </u> | |
| Little Creek Reservoir | <u>Tidewater</u> | City | Warmwater | 14 | Little Creek |
| | | James City | | | |
| Little Creek Reservoir | <u>Piedmont</u> | County | Coolwater | 9 | Norge |
| | Blue | Montgomery | | 4. | |
| Little River Reservoir | <u>Ridge</u> | County | Warmwater | 11 | Radford South |
| Lone Star Lake F | Tidometer | Cuffoll, C:4 | Womarrata | 1 / | Chualater -1- |
| (Crystal Lake) Lone Star Lake G (Crane | <u>Tidewater</u> | Suffolk City | Warmwater | 14 | Chuckatuck |
| Lake) | Tidewater | Suffolk City | Warmwater | 14 | Chuckatuck |
| Lone Star Lake I (Butler | 1 Ide Water | Bulloik City | 77 alliiwatel | 17 | Chackatuck |
| Lake) | Tidewater | Suffolk City | Warmwater | 14 | Chuckatuck |
| | | | | | |

| | | Prince William | | | |
|---|-----------------------------|-------------------------|------------|----|--|
| Lunga Reservoir | <u>Northern</u> | County | Warmwater | 9 | Joplin |
| Lunenburg Beach Lake (Victoria Lake) | <u>Piedmont</u> | Town of Victoria | Warmwater | 9 | Kenbridge West |
| Martinsville Reservoir (Beaver Creek Reservoir) | Blue Ridge | Henry County | Warmwater | 9 | Martinsville East/ Snow Creek |
| Mill Creek Reservoir | <u>Blue</u> Ridge | Amherst County | Warmwater | 9 | Piney River |
| Modest Creek Reservoir | <u>Piedmont</u> | Town of Victoria | Warmwater | 9 | Rubermont |
| Motts Run Reservoir | <u>Northern</u> | Spotsylvania County | Coolwater | 9 | Salem Church |
| Mount Jackson | 37.11 | Shenandoah | Wannanatan | 11 | Hambaas |
| Reservoir | <u>Valley</u> | County | Warmwater | 9 | Hamburg |
| Mountain Run Lake | <u>Northern</u> | Culpeper County | Warmwater | 9 | Culpeper West Salem Church/ |
| Ni Reservoir | <u>Northern</u> | Spotsylvania County | Warmwater | 9 | Spotsylvania/Brok enburg/ Chancellorsville |
| North Fork Pound Reservoir (North Fork Pound River Lake) | Southwest | Wise County | Warmwater | 11 | Flat Gap |
| Northeast Creek | Nouthous | Louise County | Wamayyatan | 0 | Dandlatan |
| Reservoir | Northern Northern | Louisa County | Warmwater | 9 | Pendleton |
| Occoquan Reservoir Pedlar Lake | Northern Blue | Fairfax County | Warmwater | 9 | Occoquan |
| (Lynchburg Reservoir) | Ridge | Amherst County | Warmwater | 11 | Buena Vista |
| Philpott Reservoir (Philpott Lake) | <u>Blue</u> <u>Ridge</u> | Henry County | Coolwater | 9 | Philpott Lake |
| Phelps Creek Reservoir (Brookneal Reservoir) | <u>Blue</u> <u>Ridge</u> | Campbell County | Warmwater | 9 | Brookneal |
| Powhatan Lakes (Upper | Piedmont | Dowhatan | Wamayyatan | 9 | Trenholm |
| and Lower) Ragged Mountain | Pleamont | Powhatan | Warmwater | 9 | Trennonn |
| Reservoir (Charlottesville Reservoir) | <u>Valley</u> | Albemarle County | Warmwater | 9 | Charlottesville West |
| Rivanna Reservoir (South Fork Rivanna Reservoir) | <u>Valley</u> | Albemarle County | Warmwater | 9 | Charlottesville East/ Charlottesville West |
| Roaring Fork | <u>Blue</u> <u>Ridge</u> | Pittsylvania County | Warmwater | 9 | Chatham |
| Rural Retreat Lake | Southwest | Wythe County | Warmwater | 11 | Cedar Springs |
| Sandy River Reservoir | Piedmont | Prince Edward County | Warmwater | 9 | Rice |
| Shenandoah Lake (Lake Shenandoah) | <u>Valley</u> | Rockingham County | Warmwater | 11 | Harrisonburg |
| Silver Lake | <u>Valley</u> | Rockingham County | Warmwater | 11 | Bridgewater |
| Smith Mountain Lake | Blue Ridge | Bedford County | Coolwater | 9 | Goodview/Moneta SW/ |

| | | | | | Smith Mountain Dam |
|--------------------------|-----------------------------|----------------|------------|------|-----------------------|
| | | | | | Abingdon/Shady |
| | | Washington | | | Valley/ |
| South Holston Reservoir | Southwest | County | Coolwater | 11 | Holston Valley |
| Speights Run Lake | <u>Tidewater</u> | Suffolk City | Warmwater | 14 | Buckhorn |
| Spring Hollow Reservoir | <u>Blue</u> Ridge | Roanoke County | Coolwater | 11 | Elliston |
| Staunton Dam Lake | Rage | roundie county | Coorwater | - 11 | Lington |
| (Staunton Reservoir) | Valley | Augusta County | Warmwater | 11 | Stokesville |
| Stonehouse Creek | Blue | , , | | | |
| Reservoir | Ridge | Amherst County | Fertilized | 9 | Piney River |
| | | Shenandoah | | | |
| Strasburg Reservoir | <u>Valley</u> | County | Warmwater | 11 | Strasburg |
| Stumpy Lake | <u>Tidewater</u> | Virginia Beach | Warmwater | 14 | Kempsville |
| Sugar Hollow Reservoir | | | | | |
| (Charlottesville | | Albemarle | | | |
| Reservoir) | <u>Valley</u> | County | Coolwater | 11 | Browns Cove |
| | | Chesterfield | | | |
| Swift Creek Lake | Piedmont | County | Warmwater | 9 | Chesterfield |
| | 5. 1 | Chesterfield | *** | | ** ** * |
| Swift Creek Reservoir | <u>Piedmont</u> | County | Warmwater | 9 | Hallsboro |
| Conitro a I also | Mallan | Rockingham | Caldanatan | 11 | D |
| Switzer Lake | Valley Blue | County | Coldwater | 11 | Brandywine |
| Talbott Reservoir | Ridge | Patrick County | Warmwater | 11 | Meadows of Dan |
| Thrashers Creek | Blue | | | | |
| Reservoir | <u>Ridge</u> | Amherst County | Warmwater | 9 | Forks of Buffalo |
| Terior Const. December 1 | 37.11. | Albemarle | *** | 0 | F |
| Totier Creek Reservoir | Valley | County | Warmwater | 9 | Esmont |
| Townes Reservoir | <u>Blue</u> <u>Ridge</u> | Patrick County | Coolwater | 11 | Meadows of Dan |
| Troublesome Creek | | Buckingham | | | |
| Reservoir | <u>Piedmont</u> | County | Warmwater | 9 | Buckingham |
| Waller Mill Reservoir | <u>Tidewater</u> | York County | Coolwater | 9 | Williamsburg |
| Western Branch | | | | | |
| Reservoir | <u>Tidewater</u> | Suffolk City | Coolwater | 14 | Chuckatuck |
| Wise Reservoir | Southwest | Wise County | Coolwater | 11 | Wise |

APPENDIX II

Lakes Prioritization Ranking Procedure

| | RESOURCE VALUE IMPORTANC E | DEGREE of USE IMPAIRMEN T | PROBLE M ID STATUS | PROBABILITY to CONTROL PROBLEM | URGENCY to ADDRESS PROBLEM | TOTALS |
|------------------------------------|-------------------------------------|------------------------------------|--------------------|--------------------------------------|-------------------------------------|--------|
| PUBLIC WATER SUPPLY | 5 x = A.1. | 5 x = A.2. | 2 x ≡ A.3. | 2 x = A.4. | 5 x = A.5. | |
| HUMAN CONSUMPTIO N FISH/BIOTA | 5 x = B.1. | 2 x = B.2. | 2 x = B.3. | 2 x = B.4. | 5 x = B.5. | |
| PRIMARY CONTACT (Swimming) | 2 x = C.1. | 2 x = C.2. | 2 x = C.3. | 2 x = C.4. | 5 x = C.5. | |
| AQUATIC LIFE PROTECTION | 2 x = D.1. | 2 x = D.2. | 2 x = D.3. | 2 x = D.4. | 2 x = D.5. | |
| BOATING/ RECREATION ACTIVITY | 1 x = E.1. | 1 x = E.2. | 1 x = E.3. | 1 x = E.4. | 1 x = E.5. | |

Priority Total =

RANKING MULTIPLIER EXPLANATIONS

PUBLIC WATER SUPPLY

A.1.: PUBLIC WATER SUPPLY - RESOURCE VALUE IMPORTANCE

- 0 = NOT APPLICABLE, No public water supply use.
- 1 = <10% of total supply and no other supplies impacted.
- 2 = >10% < 30% of total supply or <10% & other supplies impacted.
- 3 = 30% < 50% of total supply and no other supplies impacted.
- 4 = >30% < 50% of total supply and other supplies impacted.
- $5 = \ge 50\%$ of total supply.

A.2.: PUBLIC WATER SUPPLY - DEGREE of USE IMPAIRMENT

- 0 = NOT APPLICABLE, No impairment.
- 1 = DEQ preliminary data indicates possible exceedance of human health criteria and/or degraded water quality impairs treatability.
- 2 = VDH warning issued to limit consumption and/or DEQ data confirmed exceeding human health criteria.
- 3 = Suspension of use as PWS ≥ 7<30 days during any 12 month period or Included on 303d listing as threatened for PWS use.

- 4 = VDH advisory issued limiting consumption, and/or suspension of use as PWS ≥ 30 days during any 12 month period.
- 5 = Suspension of use as PWS > 60 days during any 12 month period or Included on 303d listing as impaired.

A.3.: PUBLIC WATER SUPPLY - PROBLEM IDENTIFICATION STATUS

- 0 = NOT APPLICABLE, No water supply use impairment.
- 1 = No data collected to date but strong potential for impairment to water supply use.
- 2 = Complaint info. or minimal data collected indicating strong potential for impairment.
- 3 = Included on 303d listing as threatened or sufficient information indicating impairment.
- 4 = Included on 303d listing as impaired or sufficient data to confirm impairment.
- 5 = Criteria #4 and ID of cause of impairment.

A.4.: PUBLIC WATER SUPPLY - PROBABILITY to CONTROL PROBLEM

- 0 = NOT APPLICABLE, No water supply use impairment.
- 1 = Very low probability (considered none) to control problem.
- 2 = Low probability of control, technology does not exist, extremely difficult to apply existing technology, undefined NPS causes.
- 3 = Moderate probability of control, TMDL scheduled for development, technology exists, difficult/impractical to apply existing technology.
- 4 = High probability of control, TMDL scheduled within 5 yrs., technology applied successfully elsewhere.
- 5 = Control mechanism in development with high probability of control.

A.5.: PUBLIC WATER SUPPLY - URGENCY to ADDRESS PROBLEM

- 0 = NOT APPLICABLE, No water supply use impairment.
- 1 = Very low/no urgency, not listed as impaired (303d), no significant impacts of impairment, no outside motivation.
- 2 = Low urgency for control, listed as threatened (303d), possible significant impacts of impairment not yet experienced, no outside motivation.
- 3 = Moderate urgency for control, TMDL scheduled for development, significant impacts of impairment not yet experienced, outside motivation/public requests.
- 4 = High urgency for control, TMDL scheduled within 3 yrs., significant impacts of impairment infrequently experienced, outside motivation/public requests reaching executive mgmt. levels.
- 5 = Control needed ≤ one year, significant health effects other significant impacts to community due to impairment.

HUMAN CONSUMPTION of FISH/BIOTA

B.1.: HUMAN CONSUMPTION of FISH/BIOTA - RESOURCE VALUE IMPORTANCE

- 0 = NOT APPLICABLE, No known human consumption of fish/biota from lake or human consumption of fish/biota prohibited and prohibition for human consumption of fish/biota not due to contamination.
- 1 = Minimal human consumption of fish/biota species.
- 2 = Moderate human consumption of fish/biota species.
- 3 = Significant human consumption of fish/biota species.
- 4 = Fish/biota comprise irreplaceable segment of communities= food supply.

B.2.: HUMAN CONSUMPTION of FISH/BIOTA - DEGREE of USE IMPAIRMENT

- 0 = NOT APPLICABLE, No known impairment of human consumption of fish/biota from lake or human consumption of fish/biota prohibited not due to contamination.
- 1 = Infrequent and temporary loss of resource use primarily due to non-anthropogenic causes.
- 2 = DEQ preliminary data indicates possible exceedance of human health criteria.

- 3 = VDH advisory issued limiting consumption for portion of the population, or suspension of use <30 days during any 12 month period or DEQ data confirms exceedance of FDA criteria.
- 4 = VDH advisory issued limiting consumption for entirety of the population, suspension of use ≥30 days during any 12 month period or Included on 303d listing as impaired and cause due to presence of human health toxics.
- 5 = Suspension of primary contact use > 60 days during any 6 month period or data confirms persistent exceedances of human health toxics criteria.

B.3.: HUMAN CONSUMPTION of FISH/BIOTA - PROBLEM IDENTIFICATION STATUS

- 0 = NOT APPLICABLE, No impairment to human consumption of fish/biota.
- 1 = No data collected to date but strong potential for impairment to human consumption of fish/biota.
- 2 = Complaint info. or minimal data collected indicating strong potential for impairment to human consumption of fish/biota.
- 3 = Included on 303d listing as threatened or sufficient information indicating impairment.
- 4 = Included on 303d listing as impaired or sufficient data to confirm impairment.
- 5 = Criteria #4 and ID of cause of impairment.

B.4.: HUMAN CONSUMPTION of FISH/BIOTA - PROBABILITY to CONTROL PROBLEM

- 0 = NOT APPLICABLE, No impairment to human consumption of fish/biota.
- 1 = Very low probability (considered none) to control problem.
- 2 = Low probability of control, technology does not exist, extremely difficult to apply existing technology, undefined NPS causes.
- 3 = Moderate probability of control, TMDL scheduled for development, technology exists, difficult/impractical to apply existing technology.
- 4 = High probability of control, TMDL scheduled within 5 yrs., technology applied successfully elsewhere.
- 5 = Control mechanism in development with high probability of control.

B.5.: HUMAN CONSUMPTION of FISH/BIOTA - URGENCY to ADDRESS PROBLEM

- 0 = NOT APPLICABLE, No impairment to human consumption of fish/biota.
- 1 = Very low/no urgency, not listed as threatened (303d), no significant impacts of impairment, no outside motivation.
- 2 = Low urgency for control, listed as threatened (303d), possible significant impacts of impairment not yet experienced, no outside motivation.
- 3 = Moderate urgency for control, TMDL scheduled for development, significant impacts of impairment not yet experienced, outside motivation/public requests.
- 4 = High urgency for control, TMDL scheduled within 3 yrs., significant impacts of impairment infrequently experienced, outside motivation/public requests reaching executive mgmt. levels.
- 5 = Control needed ≤ one year, significant health effects or other significant impacts to community due to impairment.

PRIMARY CONTACT (Swimming)

C.1.: PRIMARY CONTACT (Swimming) - RESOURCE VALUE IMPORTANCE

- 0 = NOT APPLICABLE, No known primary contact occurs or primary contact prohibited and is not due to contamination by indicators/pathogens.
- 1 = Primary contact not prohibited, no swimming areas designated, conditions not conducive to swimming, no data primary contact occurs.
- 2 = Minimal primary contact occurs, no swimming areas designated, conditions sporadically support swimming, information that primary contact occurs occasionally.
- 3 = Moderate primary contact occurs, few swimming areas designated, conditions usually support swimming, information that primary contact occurs seasonally.

- 4 = Significant primary contact occurs, multiple swimming areas designated, conditions support swimming, information that primary contact occurs regularly.
- 5 = Significant primary contact resource, area important recreational swimming resource, multiple swimming areas designated, loss of primary contact resource would be irreplaceable.

C.2.: PRIMARY CONTACT (Swimming) - DEGREE of USE IMPAIRMENT

- 0 = NOT APPLICABLE, No impairment or no known primary contact occurs.
- 1 = Infrequent and temporary loss of primary contact use primarily due to non anthropogenic causes-
- 2 = VDH warning issued to limit primary contact during infrequent periods, suspension of use for primary contact ≥ 7 days during any 12 month period, or Included on 303d listing as threatened for fecal coliform contamination.
- 3 = VDH advisory issued limiting primary contact for portion of the population, suspension of primary contact use >7<30 days during any 12 month period or Included on 303d listing as impaired.
- 4 = VDH advisory issued limiting primary contact for entirety of the population, suspension of primary contact use ≥ 30 days during any 12 month period or Included on 303d listing as impaired and cause due to presence of human pathogens.
- 5 = Suspension of primary contact use > 60 days during any 6 month period or persistent source of human pathogens established.

C.3.: PRIMARY CONTACT (Swimming) - PROBLEM IDENTIFICATION STATUS

- 0 = NOT APPLICABLE, no impairment or no known primary contact occurs.
- 1 = No data collected to date but strong potential for impairment primary contact use.
- 2 = Complaint info. or minimal data collected indicating strong potential for impairment.
- 3 = Included on 303d listing as threatened or sufficient information indicating impairment, documented incidence of human illness due to primary contact.
- 4 = Included on 303d listing as impaired, sufficient data to confirm impairment, or multiple incidences of human illness due to primary contact.
- 5 = Criteria #4 and ID of cause of impairment.

C.4.: PRIMARY CONTACT (Swimming) - PROBABILITY to CONTROL PROBLEM

- 0 = NOT APPLICABLE, no impairment or no known primary contact occurs.
- 1 = Very low probability (considered none) to control problem.
- 2 = Low probability of control, technology does not exist, extremely difficult to apply existing technology, undefined NPS causes.
- 3 = Moderate probability of control, TMDL scheduled for development, technology exists, good potential to apply existing technology, defined NPS causes.
- 4 = High probability of control, TMDL scheduled within 5 yrs., technology applied successfully elsewhere.
- 5 = Control mechanism in development with high probability of control.

C.5.: PRIMARY CONTACT (Swimming) - URGENCY to ADDRESS PROBLEM

- 0 = NOT APPLICABLE, no impairment or no known primary contact occurs.
- 1 = Very low/no urgency, not listed as threatened (303d), no significant impacts of impairment, no outside motivation.
- 2 = Low urgency for control, listed as threatened (303d), possible significant impacts of impairment not yet experienced, no outside motivation.
- 3 = Moderate urgency for control, TMDL scheduled for development, significant impacts of impairment not yet experienced, outside motivation/public requests.
- 4 = High urgency for control, TMDL scheduled within 3 yrs., significant impacts of impairment infrequently experienced, outside motivation/public requests reaching executive mgmt.
- 5 = Control needed ≤ one year, significant health effects or other significant impacts to community due to impairment.

AQUATIC LIFE PROTECTION

D.1.: AQUATIC LIFE PROTECTION - RESOURCE VALUE IMPORTANCE

- 0 = NOT APPLICABLE, only where use has been removed in the Water Quality Standards.
- 1 = Small/shallow warm water areas with little fishing pressure, natural conditions not conducive to significant aquatic life populations.
- 2 = Minimally significant aquatic life populations, some mixed stream areas present, natural conditions do not support significant spawning/nursery, no significant commercial or recreational fishing, no endangered, threatened, or > special interest = species.
- 3 = Moderately significant aquatic life populations, natural conditions would support significant spawning/nursery, moderately significant commercial or recreational fishing, no endangered, threatened, or >special interest= species, information of significant aquatic populations occurs seasonally.
- 4 = Significant aquatic life populations, natural conditions have historically supported significant spawning/nursery, significant commercial or recreational fishing, few number or few members of endangered, threatened, or > special interest = species, cold water fishing Class V or VI waters.
- 5 = Significant aquatic life populations, established as a significant spawning/nursery, renowned commercial or recreational fishing, many number or many members of endangered, threatened, or >special interest= species, cold water fishing Class V or VI, or Tier 3 waters, loss of aquatic life populations resource would be irreplaceable.

D.2.: AQUATIC LIFE PROTECTION - DEGREE of USE IMPAIRMENT

- 0 = NOT APPLICABLE (WHERE THIS USE HAS BEEN REMOVED IN THE WQS), or no known impairment.
- 1 = Impairment not due to anthropogenic causes, natural conditions not conducive to significant aquatic life populations.
- 2 = Minimally significant anthropogenic impairment, combination with #1, benthic monitoring rating Good Fair (slight impairment), slight reductions in aquatic life population densities or diversity.
- 3 = Moderately significant anthropogenic impairment, benthic monitoring rating Fair or Fair Poor (moderate impairment) but not identified on 303d listing, identifiable reductions in aquatic life population densities or diversity.
- 4 = Significant anthropogenic impairment, benthic monitoring rating Fair or Fair Poor (moderate impairment) and IS identified on current 303d listing, identifiable reductions in aquatic life population densities or diversity which has effect on aquatic community.
- 5 = Severe anthropogenic impairment, benthic monitoring rating Poor (severe impairment) and IS identified on current 303d listing, identifiable reductions in aquatic life population densities or diversity which has irreplaceable/permanent effect on aquatic community.

D.3.: AQUATIC LIFE PROTECTION - PROBLEM IDENTIFICATION STATUS

- 0 = NOT APPLICABLE, No impairment to fish/biota.
- 1 = No data collected to date but potential for impairment to aquatic community.
- 2 = Complaint info. or minimal data collected indicating potential for impairment to aquatic community.
- 3 = Included on 303d listing as threatened or sufficient information indicating impairment.
- 4 = Included on 303d listing as impaired or sufficient data to confirm impairment.
- 5 = Criteria #4 and ID of cause of impairment.

D.4.: AQUATIC LIFE PROTECTION - PROBABILITY to CONTROL PROBLEM

- 0 = NOT APPLICABLE, no impairment.
- 1 = Very low probability (considered none) to control problem.
- 2 = Low probability of control, technology does not exist, extremely difficult to apply existing technology, undefined NPS causes.

- 3 = Moderate probability of control, TMDL scheduled for development, technology exists, good potential to apply existing technology, defined NPS causes.
- 4 = High probability of control, TMDL scheduled within 5 yrs., technology applied successfully elsewhere.
- 5 = Control mechanism in development with high probability of control.

D.5.: AQUATIC LIFE PROTECTION - URGENCY to ADDRESS PROBLEM

- 0 = NOT APPLICABLE, no impairment or aquatic life resource does not apply.
- 1 = Very low/no urgency, not listed as threatened (303d), no significant impacts of impairment, no outside motivation.
- 2 = Low urgency for control, listed as threatened (303d), possible significant impacts of impairment not yet experienced, no outside motivation.
- 3 = Moderate urgency for control, TMDL scheduled for development, significant impacts of impairment not yet experienced, outside motivation/public requests.
- 4 = High urgency for control, TMDL scheduled within 3 yrs., significant impacts of impairment infrequently experienced, outside motivation/public requests reaching executive mgmt.
- 5 = Control needed ≤ one year, significant health effects or other significant impacts to community due to impairment.

BOATING/RECREATION ACTIVITY

E.1.: BOATING/RECREATION ACTIVITY - RESOURCE VALUE IMPORTANCE

- 0 = NOT APPLICABLE, No known boating/recreation activity occurs due to no accessibility or activity is prohibited and is not due to anthropogenic activity.
- 1 = Small/shallow water areas with little boating/recreation activity, natural conditions not conducive to significant boating/recreation activity.
- 2 = Minimally significant boating/recreation activity, some mixed stream areas present, occasionally natural conditions do not support boating/recreation activity, waters not identified to support boating/recreation activity, minimal public access allowed.
- 3 = Moderately significant boating/recreation activity, natural conditions would usually support significant boating/recreation activity, moderate public access allowed, moderate boating/recreation activity occurs seasonally.
- 4 = Significant boating/recreation activity, natural conditions have historically supported significant boating/recreation activity, public access allowed at multiple locations and/or waterside parks provided, boating/recreation activity routinely scheduled for these waters, boating/recreation activity occurs > six months during a year.
- 5 = Significant boating/recreation activity, established as a significant/renowned area of boating/recreation activity, large scale boating/recreation activity routinely scheduled for these waters, loss of resource would be irreplaceable.

E.2.: BOATING/RECREATION ACTIVITY - DEGREE of USE IMPAIRMENT

- 0 = NOT APPLICABLE, no known impairment.
- 1 = Impairment not due to anthropogenic causes, natural conditions not conducive to boating/recreation activity.
- 2 = Minimally significant anthropogenic impairment to boating/recreation activity, combination with #1.
- 3 = Moderately significant anthropogenic impairment to boating/recreation activity, impairment to portion of the user community.
- 4 = Significant anthropogenic impairment to boating/recreation activity, impairment to majority of the user community, identifiable reductions in use by boating/recreation community.
- 5 = Severe anthropogenic impairment to boating/recreation activity, impairment to all but minority of the user community, identifiable reductions in use by boating/recreation community which has irreplaceable/permanent effect on user community.

E.3.: BOATING/RECREATION ACTIVITY - PROBLEM IDENTIFICATION STATUS

- 0 = NOT APPLICABLE, No impairment to boating/recreation activity.
- 1 = No data collected to date but strong potential for impairment to boating/recreation activity.
- 2 = Complaint info. or minimal data collected indicating strong potential for impairment to boating/recreation activity.
- 3 = Confirming studies completed or sufficient information indicating impairment to boating/recreation activity.
- 4 = Confirming studies completed indicating causes of impairment or sufficient data to confirm impairment boating/recreation activity.
- 5 = Criteria #4 and ID of remedial actions to remove impairment to boating/recreation activity.

E.4.: BOATING/RECREATION ACTIVITY - PROBABILITY to CONTROL PROBLEM

- 0 = NOT APPLICABLE, no impairment to boating/recreation activity.
- 1 = Very low probability (considered none) to control problem.
- 2 = Low probability of control, technology does not exist, extremely difficult to apply existing technology, undefined NPS causes.
- 3 = Moderate probability of control, TMDL scheduled for development, technology exists, good potential to apply existing technology, defined NPS causes.
- 4 = High probability of control, TMDL scheduled within 5 yrs., technology applied successfully elsewhere.
- 5 = Control mechanism in development with high probability of control.

BOATING/RECREATION ACTIVITY

E.S.: BOATING/RECREATION ACTIVITY - URGENCY to ADDRESS PROBLEM

- 0 = NOT APPLICABLE, no impairment to boating/recreation activity or resource does not apply.
- 1 = Very low/no urgency, no significant impacts of impairment, no outside motivation.
- 2 = Low urgency for control, possible significant impacts of impairment not yet experienced, no outside motivation.
- 3 = Moderate urgency for control, significant impacts of impairment not yet experienced, outside motivation/public requests.
- 4 = High urgency for control, remediation activities are scheduled within 3 yrs., significant impacts of impairment infrequently experienced, outside motivation/public requests for remediation reaching executive mgmt. levels.
- 5 = Control needed < one year, significant health effects or other significant impacts to community due to impairment.

I:\stephene\assign\lakeprio.wpd

APPENDIX III

Significant Lakes and Reservoirs by Region

Northern Regional Office - 18 Reservoirs/Lakes

Abel Lake Stafford Co. 185 (Acres) PWS

Lake Anna Louisa, Spotsylvania, Orange 9,600

Aquia Reservoir Stafford Co. 219 PWS

(Smith Lake)

Beaverdam Reservoir Loudoun Co. 350 PWS

Breckenridge Reservoir Prince William Co. 85 PWS

Burke Lake Fairfax Co. 218 VDGIF

Curtis Lake Stafford Co.

Goose Creek Reservoir Loudoun Co. 140 PWS

Hunting Run Reservoir Spotsylvania Co. 430 PWS

Lake Orange Orange Co. 124 VDGIF

Lake Manassas Prince William Co. 741 PWS

Lunga Reservoir Prince William Co. 420 PWS

Motts Run Reservoir Spotsylvania Co. 160 PWS

Mountain Run Lake Culpeper Co. 75 PWS

Ni Reservoir Spotsylvania Co. 400 PWS

Northeast Creek Res. Louisa Co. 49 PWS

Occoquan Reservoir Fairfax, Prince William Co. 1700 PWS

Lake Pelham Culpeper Co. 253 PWS

Piedmont Regional Office - 12 Reservoirs/Lakes

Airfield Pond Sussex Co. 105 VDGIF

Amelia Lake Amelia Co. 110 VDGIF

Brunswick Lake Brunswick Co. 150 VDGIF

Lake Chesdin Chesterfield Co. 3196 PWS

Chickahominy Lake Charles City Co. 1500 PWS

Diascund Reservoir New Kent Co. 1700 PWS

Emporia Lake Greensville Co. 210 PWS

Falling Creek Reservoir Chesterfield Co. 110

Great Creek Reservoir Lawrenceville 305

Harrison Lake Charles City Co.

Lakeview Reservoir Chesterfield Co.

Swift Creek Lake Chesterfield Co. 156

Swift Creek Reservoir Chesterfield Co. 1800 PWS

Blue Ridge Regional Office (BRRO) Lynchburg Office - 24 Reservoirs/Lakes

Briery Creek Lake Pr. Edward Co. 845 VDGIF

Phelps Creek Reservoir Campbell Co. 26 PWS

Cherrystone Reservoir Pittsylvania Co. 118 PWS

Georges Creek Reservoir Pittsylvania Co. 10 PWS

Lake Gordon Mecklenburg Co. 112 VDGIF

Graham Creek Reservoir Amherst Co. 48 PWS

Banister Lake Halifax Co. 381 PWS

Holiday Lake Appomattox Co. 115

Kerr Reservoir (Va.'s portion) Halifax Co. 33251 ACOE/PWS

Keysville Reservoir Charlotte Co. 42 PWS

Lake Conner Halifax Co. 103 VDGIF

Lake Gaston (Va.'s portion) Brunswick Co. 5530 PWS

Lunenburg Beach Lake Town of Victoria 12 PWS

Mill Creek Reservoir Amherst Co. 189

Modest Creek Reservoir Town of Victoria 21 PWS

Nottoway Falls Lake Lunenburg Co. 32 PWS

Fort Pickett Reservoir Nottoway Co. 198

Lake Nottoway Nottoway Co. 55 PWS

Pedlar Lake Amherst Co. 117 PWS

Roaring Fork PittsvIvania Co. 25 PWS

Sandy River Reservoir Prince Edward Co. 740

Stonehouse Creek Reservoir Amherst Co. 125

Thrashers Creek Reservoir Amherst Co. 110

Troublesome Creek Reservoir Buckingham Co. 72 PWS

(SCS Impoundment #2)

Southwest Regional Office - 11 Reservoirs

Big Cherry Lake Wise Co. 106 PWS

J. W. Flannagan Reservoir Dickenson Co. 1143 ACOE/PWS

Hungry Mother Lake Smyth Co. 108 DCR

Lake Keokee Lee Co. 100 VDGIF

Laurel Bed Lake Russell Co. 210 VDGIF

North Fork Pound Reservoir Wise Co. 154 ACOE/PWS

South Holston Reservoir Washington Co. 1810 TVA/PWS

Wise Reservoir Wise Co. 30 WISE/PWS

Rural Retreat Lake Wythe Co. 85 VDGIF

Hidden Valley Lake Russell Co. 90 VDGIF

Bark Camp Lake Scott Co. 47 USFS

Tidewater Regional Office - 21 Reservoirs/Lakes

Lake Cahoon Suffolk City 454 PWS

Lake Burnt Mills Isle of Wight Co. 638 PWS

Harwood Mills Reservoir York Co. 258 PWS

Lake Kilby Suffolk City 200 PWS

Lake Lawson Virginia Beach 75

Lee Hall Reservoir Newport News 290 PWS

Little Creek Reservoir Norfolk City 200 PWS

Little Creek Reservoir James City Co. 926 PWS

Lone Star Lake F Suffolk City 19 PWS

Lone Star Lake G Suffolk City 90 PWS

Lone Star Lake I Suffolk City 33 PWS

Lake Meade Suffolk City 490 PWS

Lake Prince Suffolk City 709 PWS

Lake Smith Norfolk City 185 PWS

Speights Run Lake Suffolk City 118 PWS

Stumpy Lake Virginia Beach 263

Waller Mill Reservoir York Co. 288 PWS

Lake Whitehurst Norfolk City 495 PWS

Lake Wright Norfolk City 12

Western Branch Reservoir Norfolk City 1205 PWS

Lake Drummond Suffolk City 3242

Valley Regional Office - 18 Reservoirs/Lakes

Beaver Creek Reservoir Albemarle Co. 104 PWS

Douthat Lake Bath Co. 35

Coles Run Reservoir Augusta Co. 7 USFS/PWS

Elkhorn Lake Augusta Co. 55 USFS/PWS

Lake Albemarle Co.

Lake Frederick Co. 120 VDGIF

Lake Nelson Co.

Lake Robertson Rockbridge Co.

Mount Jackson Reservoir Shenandoah Co.

Ragged Mount Reservoir Albemarle Co. 54 PWS

Rivanna Reservoir Albemarle Co. 390 PWS

Shenandoah Lake Rockingham Co.

Silver Lake Rockingham Co. 10.9 PWS

Staunton Dam Lake Augusta Co. 30 PWS

Strasburg Reservoir Shenandoah Co.

Switzer Lake Rockingham Co. 110 USFS/PWS

Sugar Hollow Reservoir Albemarle Co. 47 PWS

Totier Creek Reservoir Albemarle Co. 66 PWS

BRRO Roanoke Office - 18 Reservoirs/Lakes

Beaverdam Creek Reservoir Bedford Co. 70 PWS

Bedford (Stony Cr.) Reservoir Bedford Co. 25 PWS

Carvin Cove Reservoir Botetourt Co. 668 PWS

Claytor Lake Pulaski Co. 4349 PWS

Clifton Forge (Smith Cr.) Reservoir Alleghany Co. 12 PWS

Falling Creek Reservoir Bedford Co. 18 PWS

Fairystone Lake Henry Co. 123

Gatewood Reservoir Pulaski Co. 182 PWS

Hogan Lake Pulaski Co. 43 PWS

Leesville Reservoir Bedford Co. 2728 PWS

Little River Reservoir Montgomery Co. 63 PWS

Martinsville Reservoir Henry Co. 192 PWS

Lake Moomaw Bath Co. 2303 ACOE

Philpott Reservoir Henry Co. 2893 ACOE

Smith Mountain Lake Bedford Co. 19994 PWS

Spring Hollow Reservoir Roanoke Co. 121 PWS

Talbott Reservoir Patrick Co. 125

Townes Reservoir Patrick Co. 21

Total 122 Significant Reservoirs/Lakes statewide

PWS = Public Water Supply

VDGIF = Virginia Department of Game and Inland Fisheries

ACOE = Army Corps of Engineers

TVA = Tennessee Valley Authority

Bold = Nutrient WQ Stand